Innovative Trends in Strategic Environmental Assessment in the United States:

Federal Land Management Agencies Are Leading the Way

IAIA 2004

Vancouver, British Columbia

by

Ronald Bass Jones & Stokes

PA-134







Ronald Bass, J.D., A.I.C.P.

Jones & Stokes

78 6th Street

Ashland, Oregon, USA

Telephone: (541) 488-5767

Fax: (541) 488-3278

Email: rbass@jsanet.com



Federal Land Management Agencies

U.S. Forest Service

National Forests
 National Forest Management Plans



U.S. Bureau of Land Management

Resource Areas
 Resource Management Plans



U.S. Fish and Wildlife Service

Wildlife Refuges
 Comprehensive Conservation Plans



National Park Service

National Parks
 General Management Plans

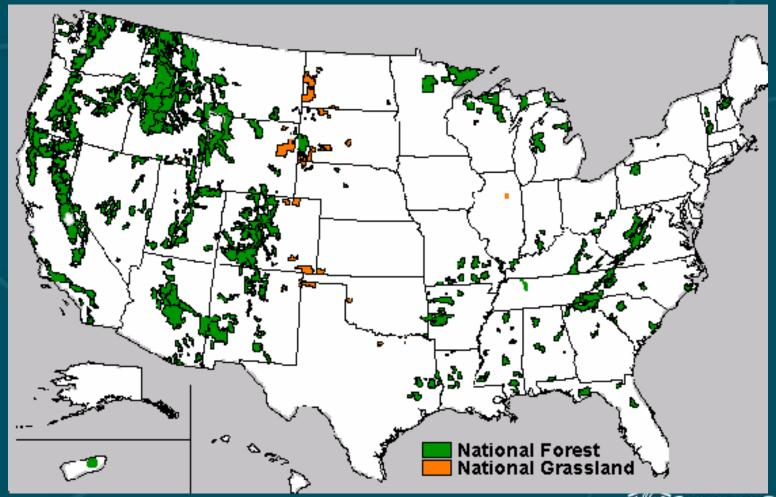


Legal Framework for Federal Land Management

Agency	Acres Managed (Approx in millions	Type and number of planning units	Planning Law	Planning Handbook And web site
U.S Forest Service	200	Forests 156 Grassland 20	National Forest Management Act	http://www.fs.fed.us/emc/nfma/ NFMA New Land and Resource Management Prototype
Bureau of Land Management	270	Resource Areas 59 Monuments 15	Federal Land Policy and Management Act	http://www.blm.gov/planning/policy_flpma.ht ml BLM Land Use Planning Handbook H-1601-1
National Park Service	83	Parks 54 Historic Sites 103	National Park Service Organic Act	<u>http://planning.nps.gov/tools.cfm</u> Director ② s Order # 2 ∞ National Park Planning Guidance
U.S. Fish and Wildlife Service	90	Wildlife Refuges 530	National Wildlife Refuge System Administrative/ Improvement Act	http://refuges.fws.gov/policyMakers/NWRpolicies Jones & Stokes

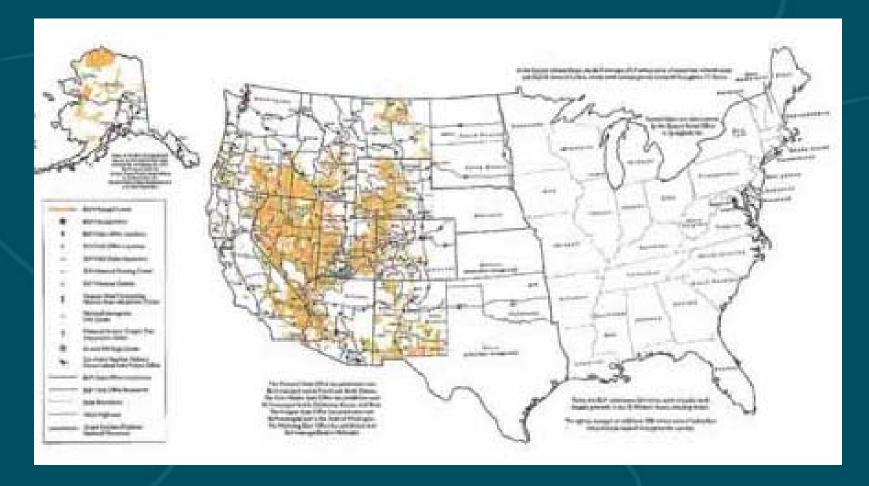
U.S. Forest Service National Forests and Grasslands





Lands Administered by U.S. Bureau of Land Management





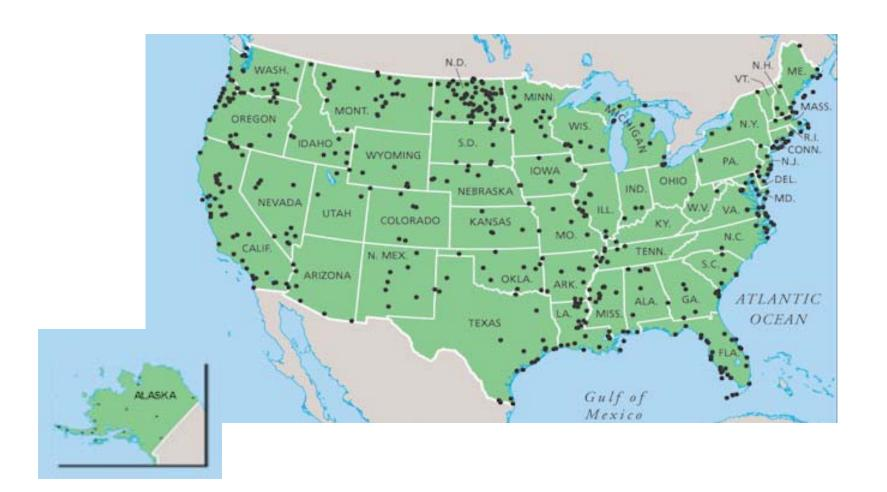






U.S. Fish and Wildlife Service National Wildlife Refuges





Under NEPA Definition of "Federal Action" Includes:

- Policies
- Programs
- Plans
- Projects
- Funding
- Approval of private activities

Programmatic Environmental Impact Statements on Land Use Plans (Submitted to EPA for Review in 2003)

FOR	EST SERVICE
I	J 基 S
181	MENT OF NEWDOON
US.0	EPARTMENT OF THE INTERIOR PEAU OF LAND HAVIAGEMENT

USFS

14



BLM

20



NPS

23



USF&WS

0 *

USF&WS typically prepares a comprehensive conservation plan relying on Environmental Assessment rather than an EIS



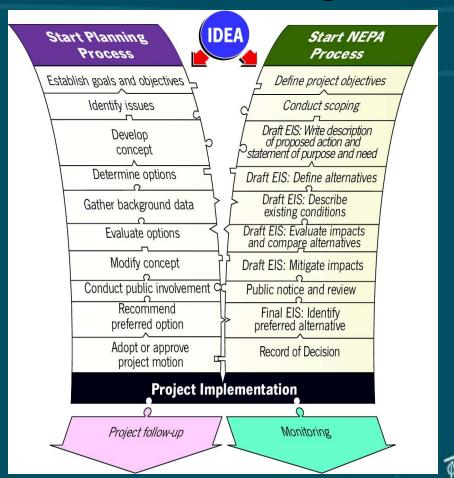
Trends Collaborative Planning

- Increased involvement of State and Local agencies
- Increased involvement of Native American Tribes
- Increased use of:
 - Scoping
 - Public Meetings
 - Task Forces/committees
- Consensus-based management



Trends

Total Integration between EIA and Land Use Planning





Trends Integration between Planning and Other Laws

- Endangered Species Act
- Clean Water Act
- Clean Air Act
- National Historic Preservation Act
- Wilderness Act
- Wild and Scenic Rivers Act



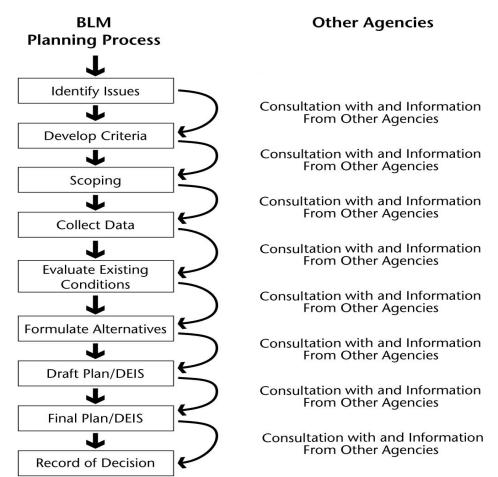






Trends Integration with Other Laws

What Does Integration Mean



Trends

Distinguishing Program-Level Analysis from Project-Level Analysis

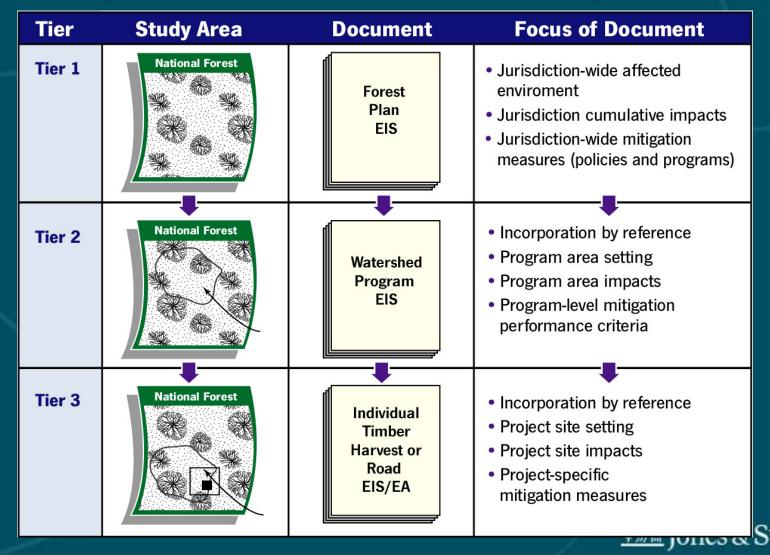
NEPA Requirement	Programmatic Documents	Project-Level Documents
Tier	First-tier	Second-tier
Proposed Action	The entire plan including goals, objectives, actions, and maps	Specific proposed activity or facility
Alternatives	Built into the plan; typically have different objectives	Differing ways to meet the same objective
Affected Environment	Broad geographic area	Individual site and surroundings
Main impact focus	Cumulative Effects	Direct and Indirect Effects
Mitigation Measures	Conceptual and built-into the plan	Specific and typically added to a proposed action Jones & Stokes



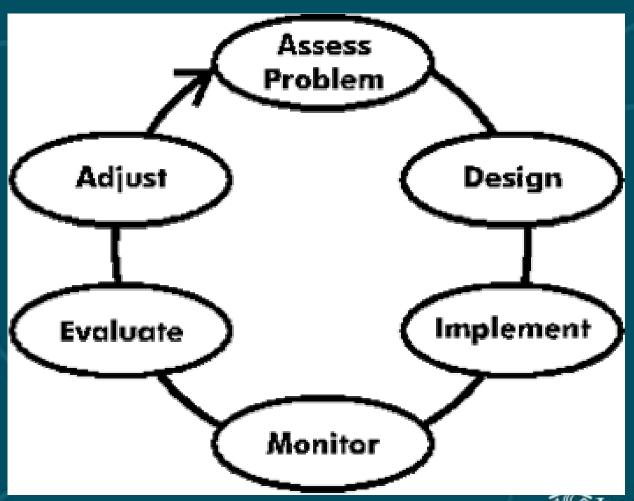


- U.S. Forest Service http://maps.fs.fed.us/fp/r2/arnf/
- 1. Model Principles of National Forest Planning
- Prototype NFMA Forest Plan—Charting a New Path (Power Point Presentation)
- 3. Foundations of Forests Planning—Vol. 1, Model of a Forest Plan
- 4. Foundations of a Forest Planning—Vol. 2, Building a Forest Plan
- 5. Plan Example—The Land and Resource Management Plan for the Arapaho and Roosevelt National Forests and Pawnee National Grassland

Trends Tiering and Other "Streamlining" Tools



Trends Adaptive Management



<u>∮∭⋒</u> Jones & Stokes

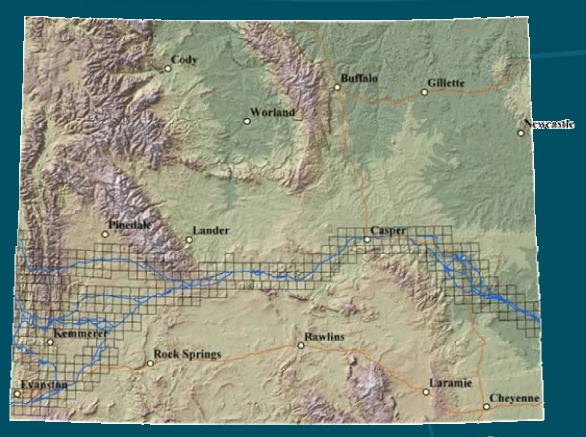
Trends Legal Defensibility

Conclusions
In EIS

Reasons/Explanation

Substantial Evidence
Facts - Data - Studies - Models - Analysis

Trends Use Information Technology, Especially GIS



Trends Evaluating "Environmental Justice"

Environmental Justice: "Fair and equitable treatment of people, regardless of race and income level, in the implementation of environmental laws, regulations, and policies"




Environmental Justice: The Fundamental Question

Would the proposed action result in environmental impacts to low income or minority populations that are disproportionately high or adverse as compared to the impacts on the general population?

Trends

Contemporary Land Use Issues Facing Facing Federal Land Managers











Thank you for attending

Innovative Trends in Strategic Environmental Assessment in the United States

For further information you can reach us at our web site:

http://www.jonesandstokes.com

or at one of these locations in the western U.S.



Office Locations



💯 Jones & Stokes